




Fort Stewart & Hunter Army Airfield Newcomers Fair




MG Leopoldo A. Quintas CSM Daniel T. Hendrex

Celebrating 100 Years of Marne Pride











SEARCH Q

FORT STEWART-HUNTER ARMY AIRFIELD

Home of the 3rd Infantry Division - Rock of the Marne











Demographics



Land

284,924 acre total holdings 261,876 acre Training Support Complex, with:

- 132 Total Training Areas
- 59 Direct Fire Ranges
- 52 Indirect Fire Ranges
- Mounted/Dismounted Maneuver Areas
- Airfields/Landing Zones
- Simulators/Devices

Roads (paved and unpaved)
922 Miles

Paved Area (excluding roads)
89.2 Million square yards

Railroads
23 Miles

Utilities 959 Miles

- Electric 543 Miles
- Gas 60 Miles
- Water/Sewer 356 Miles



Community Partners

Hinesville, Savannah and cities and towns in our surrounding counties of Liberty, Chatham, Bryan, Long, Evans and Tattnall.

Liberty and Bryan County School Districts Savannah-Chatham County Public School Districts

Liberty, Chatham and Bryan County Commissions Hinesville Downtown Development Authority Savannah Economic Development Authority

Privatized Housing

- 3,630 Family Housing (2,932@ FS, 698 @ HAAF)
- 334 Single Soldier Units

Barracks Capacity

(PP & WTU) 8,524 Soldier Capacity

Buildings

Retirees

22.5 million square feet

Supported Population

Military (AC/RC)	19,882
Full-time Civilian	2,678
Total Military/Civilian	22,560
Family Members	30,220

10,972

35,999

77,191

* Within a 40 Mile Radius

Retired Dependents

Total Dependents*

Total Supported: 109,802

Source: Army Stationing and Installation Plan (ASIP)



Training Division



Small Unit Leaders Catalog of Training Enablers

A comprehensive pocket sized guide of available Training Resources for the Platoon/Squad/Team Leaders at Ft. Stewart/Hunter Army Airfield. Provides detailed information on TADSS, Simulations and Ranges that are easily obtained to support Platoon and Squad homestation training

















For Training Support Information you have 24/7 access from any computer connected to the Internet

AKO Address is: https://www.us.army.mil/suite/page/484150/



Training Support

Ranges

- 279,206 acres of Training Land and Ranges.
- 104 live fire facilities; 23 small arms ranges, 7 gunnery ranges, 52 indirect firing points, 3 shoothouses, 7 UOSs, 11 special use facilities.
- 575 miles of paved roads, 313 miles of dirt roads, 537 miles of tank trailsthe distance from Ft. Stewart to Denver, Colorado.





Colmar Urban Training Facility

- 26 Training Buildings of which 24 are Instrumented.
- Single level and multi-story buildings with breach able doors.
- Replication of residential housing and commercial businesses
- Furnishings and props to add to realism.



Virtual Training Facility

The Virtual Training Facility (VTF) centralized all Engagement Skill Trainer (EST) devices located on Ft. Stewart.

- Provides a three day (24 hour)
 Instructor/Operator (I/O) Course.
- Drive-in capability to support Wheeled Vehicles up to MRAP.
- 70 Firing Lanes
- Heavy Weapons Suite
- Three Operational Modes –
 Marksmanship, Unit Collective
 Squad level and Shoot/Don't Shoot
- Similar capabilities at Hunter Army Airfield EST facility.



Virtual Battle Space 3

A semi-immersive, shared first-person shooter training environment suitable for squads, platoons & companies to maneuver and practice:

- Troop Leading Procedures (TLPs)
- Tactical operations & decision making
- Mounted & dismounted operations
- Reaction to IEDs, snipers, ambushes, etc.
- Everything that happens in VBS3 is recorded and available for AARs
- Multiple weapons/vehicle platforms
- Integrates Fire Support, CAS & Aviation



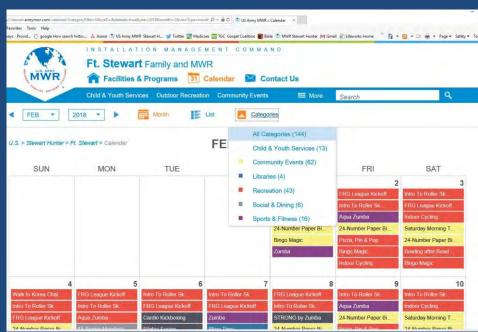


Get Connected









StewartHunterMWR.com