### Former Maneuver Area A Remedial Investigation Fort Bliss, Texas

Public Meeting November 16, 2016

### Agenda

- Purpose
- Terminology
- Location and Use of Former Maneuver Area A
- Description of the Remedial Investigation
- Remedial Investigation Results
- Alternatives for Remedial Action
- Preferred Alternatives for Each Site

#### Purpose

- Fulfill the requirement to seek public input into the Decision Document for four sites within Fort Bliss Former Maneuver Area A
- Present the proposed plan and the preferred alternative at each of the four sites within the Former Maneuver Area A
- The public comment period ends
   December 6, 2016

#### Terminology

- Remedial Investigation (RI) in depth study of a contaminated site to determine the nature and extent of contamination
- Munitions and Explosives of Concern (MEC) military munitions that may pose an explosive risks (i.e., unexploded ordnance) to receptors



#### Terminology

- Munitions Constituents (MC) materials or their breakdown products released from unexploded ordnance or other munitions
- Munitions Debris (MD) remnants of military munitions (e.g., fragments, projectiles, casings) remaining after use or disposal (item has detonated but pieces of the item remain)

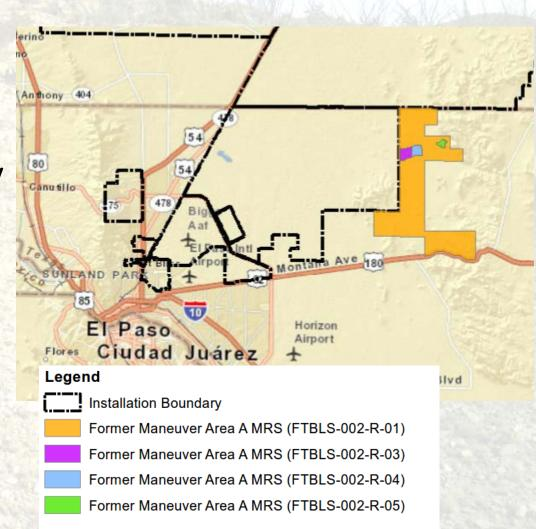






### Location and Use of Former Maneuver Area A

- Former Maneuver Area A is located east of Fort Bliss
- The site was historically utilized for military training exercises
- None of the land is currently owned by or located in an areas utilized by Fort Bliss for training activities

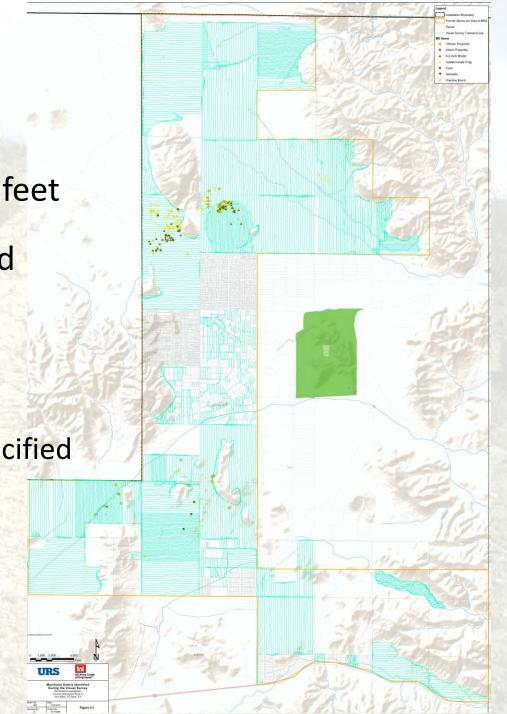


#### Description of the Remedial Investigation

- RI fieldwork was completed in 2013
- The fieldwork consisted of the following (discussed further on following slides):
  - Visual Surveys
  - -Geophysical/Intrusive Investigation
  - -MC Sampling
  - -MEC Disposal



- A total of 5,033,28 linear feet of visual transects were completed. MD identified included:
  - (32) 105mm fragments
  - (3) 20mm fragments
  - (138) 4.2-inch fragments
  - (201) fragments of unspecified ordnance
  - (9) fuzes
  - (3) grenades
  - (9) practice bombs



### Geophysical/Intrusive Investigation

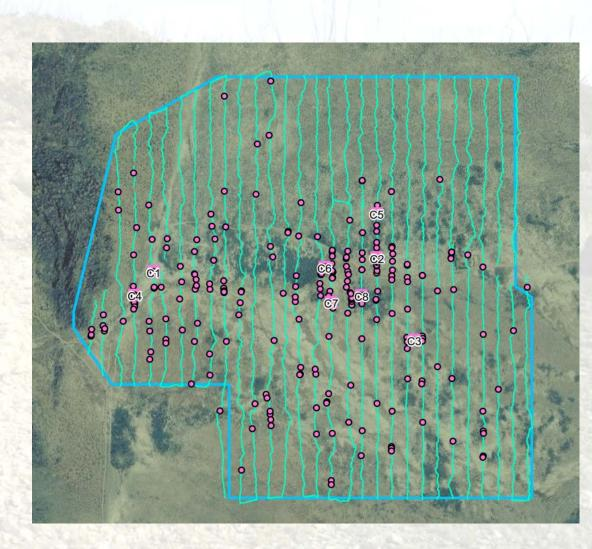
 Geophysical investigations were completed at 12 smaller areas within Former Maneuver Area A



 All anomalies identified during the geophysical investigation were included in the intrusive investigation

### Geophysical/Intrusive Investigation

 Example of geophysical investigations transects completed in MRS FTBLS-002-R-04



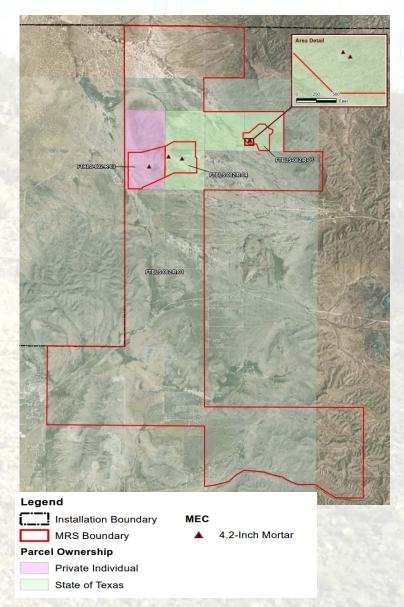
### **MEC** Disposal



Disposal of a 4.2-inch mortar

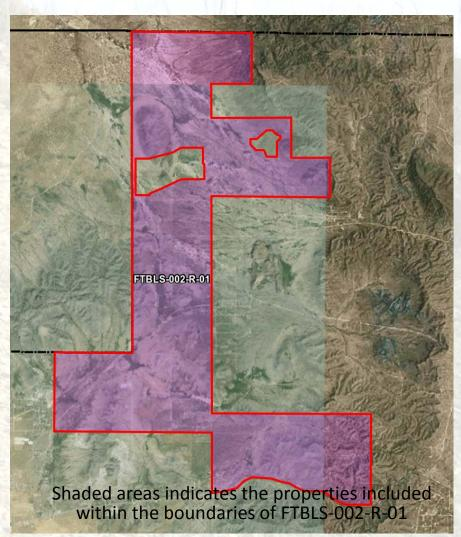
#### Remedial Investigation Results

- Based on the results of the RI, the Former Maneuver Area A was subdivided into smaller areas
  - Former Maneuver Area A (FTBLS-002-R-01)
  - Former Maneuver Area A (FTBLS-002-R-03)
  - Former Maneuver Area A (FTBLS-002-R-04)
  - Former Maneuver Area A (FTBLS-002-R-05)



## Former Maneuver Area A (FTBLS-002-R-01)

- Encompasses 23,357 acres
- Property owned by 2,514 landowners and the State of Texas (Texas General Land Office)
- Current uses include residential homes, commercial businesses, light industry, and undeveloped land

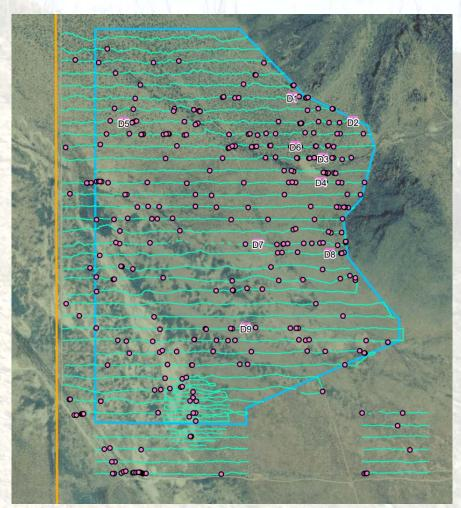


## Former Maneuver Area A (FTBLS-002-R-01)

- No MEC discovered
- 34 MD items identified on the surface and
   25 MD items recovered in the subsurface
- Some MD items included:
  - 105mm projectile fragments
  - 4.2-inch mortar fragments
  - Practice bombs
  - Grenade fragments

## Former Maneuver Area A (FTBLS-002-R-03)

- 520 acres
- Privately owned
- Sparsely vegetated, undeveloped land utilized for ranching and recreation



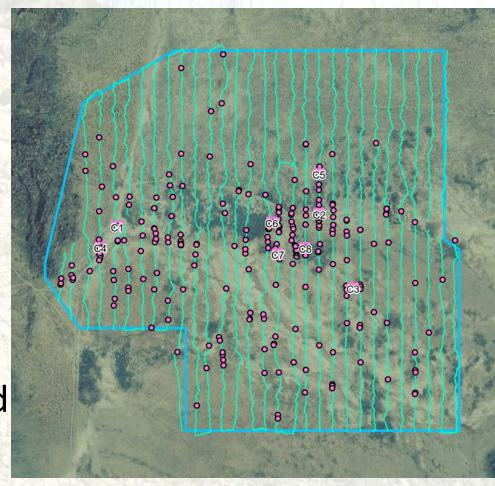
Geophysical investigation transects at FTBLS-002-R-03

## Former Maneuver Area A (FTBLS-002-R-03)

- One MEC item discovered
- 87 MD items identified on the surface and 378 MD items recovered from the subsurface
  - 4.2-inch mortar fragments
  - M2 fuzes
  - Bomb Fins
  - Flare Casings
  - 37mm Casings
- Concentrated areas of 4.2-inch mortar MD suggests the area was historically used as a target
- MC sampling completed at FTBLS-002-R-03 indicated contaminants of concern are below TCEQ screening levels

## Former Maneuver Area A (FTBLS-002-R-04)

- Encompasses 397 acres
- Owned by the State of Texas (Texas General Land Office) and leased to a private individual
- Site is located within a larger fenced area
- Undeveloped land utilized for ranching and recreation



Geophysical investigation transects at FTBLS-002-R-04

## Former Maneuver Area A (FTBLS-002-R-04)

- Two MEC items identified
- 78 MD items discovered on the surface and 355 MD items recovered from the subsurface
  - 4.2-inch mortar fragments and baseplates
  - M2 fuzes
- Concentrated areas of MD suggest the area was historically used as a target for 4.2-inch mortars
- MC sampling completed at FTBLS-002-R-04 indicated all contaminants of concern are below TCEQ screening levels

## Former Maneuver Area A (FTBLS-002-R-05)

- Encompasses 203 acres
- Currently owned by the State of Texas (Texas General Land Office) and leased to a private individual
- Site is located within a larger fenced area
- Undeveloped land utilized for ranching and recreation

# Former Maneuver Area A (FTBLS-002-R-05)



Geophysical investigation transects in the western portion of FTBLS-002-R-05



Geophysical investigation transects in the eastern portion of FTBLS-002-R-05

## Former Maneuver Area A (FTBLS-002-R-05)

- Two MEC items identified
- 4 MD items identified on the surface and 69 MD items were recovered in the subsurface
  - 4.2-inch mortar fragments
  - M2 fuzes
- Concentrated areas of MD suggest the area was historically used as a target for 4.2-inch mortars
- MC sampling completed at FTBLS-002-R-05 indicated all contaminants of concern are below TCEQ screening levels

#### Alternatives for Remedial Action

- The feasibility study considered the following alternatives to address MEC and/or MD identified at the four sites:
  - No Action
  - Public Awareness Program
  - Land Use Controls
  - MEC Surface Clearance
  - MEC Surface and Subsurface Clearance

#### No Action

- No Action alternative assumes No Further Action would be taken
  - No land use controls would be implemented
  - No capital or operations and maintenance costs
  - This alternative is required as a baseline comparison purposes

#### Public Awareness Program

- The public awareness program would include the following:
  - Maintaining the administrative record and information repository
  - Preparing and issuing press releases
  - Preparing and distributing fact sheets
  - Updating the Public Affairs Mailing List
  - Public Meetings

#### Land Use Controls

- The land use controls alternative would include the following:
  - Implementing the public awareness program
  - Installation of physical barriers (fences) and warnings (signs)
  - Periodic inspections to assess the condition of the site

#### **MEC Surface Clearance**

- The MEC surface clearance alternative would include the following:
  - Completing a 100 percent surface clearance of the site
  - -Implementing the public awareness program
  - Periodic inspections to assess the condition of the site

## MEC Surface Clearance and MEC Subsurface Removal

- The MEC surface clearance and MEC subsurface removal alternative would include the following:
  - Completing surface clearance of the entire site
  - Completing a subsurface clearance to 4 feet below ground surface of the entire site

#### **Evaluation of Alternatives**

- Each alternative was evaluated against the following nine criteria:
  - Overall Protection of Human Health and the Environment
  - Compliance with Applicable or Relevant and Appropriate Requirements
  - Short-Term Effectiveness
  - Long-Term Effectiveness and Permanence
  - Reduction of Toxicity, Mobility, and Volume through Treatment
  - Implementability
  - Cost
  - State Acceptance
  - Community Acceptance

#### Selection of Preferred Alternatives

The alternatives were evaluated for each site.

Based on the results of the evaluations a preferred alternative has been selected for each site. The preferred alternative:

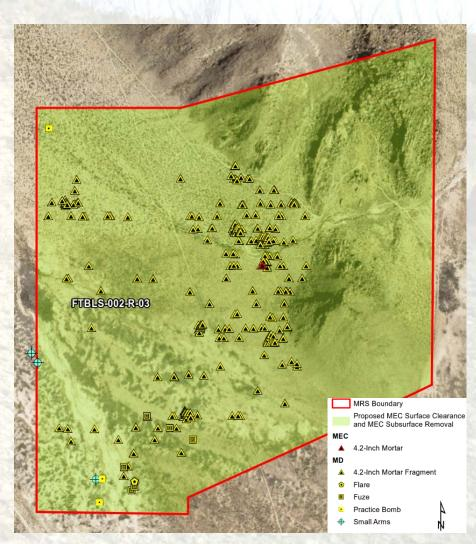
- Is technically and administratively feasible
- Provides the best balance of cost and reduction of risk to human health

# Preferred Alternative for Former Maneuver Area A (FTBLS-002-R-01)

- The preferred alternative is the Public Awareness Program. This alternative was selected because:
  - -No MEC items identified
  - -Limited amounts of MD identified
  - -No risks to human health identified

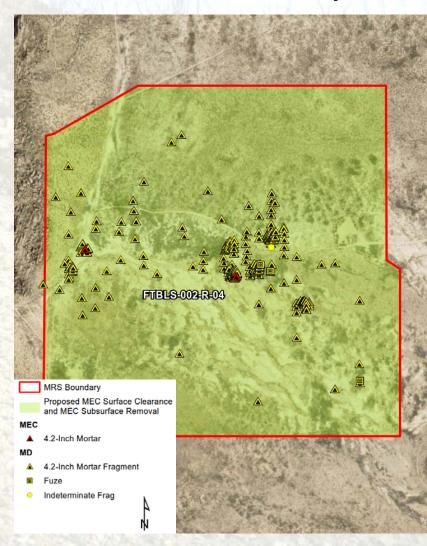
# Preferred Alternative for Former Maneuver Area A (FTBLS-002-R-03)

- The preferred alternative is MEC surface clearance and MEC subsurface removal. This alternative was selected because:
  - MEC identified at this site
  - MD identified at this site in concentrations suggesting it was a target area
  - There is the potential for interactions between receptors and MEC items
  - The remedy is technically feasible and provides the best balance of effectiveness and risk reduction



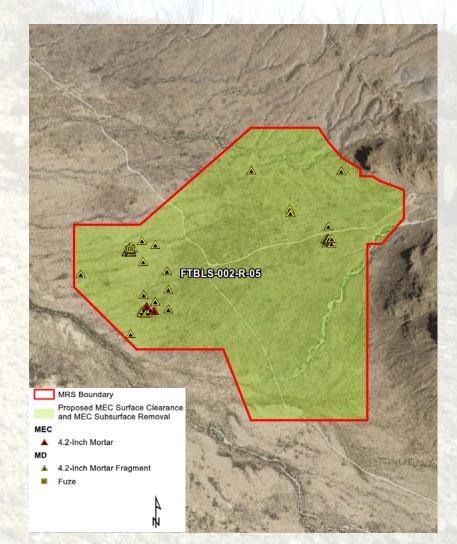
# Preferred Alternative for Former Maneuver Area A (FTBLS-002-R-04)

- The preferred alternative is the MEC surface clearance and MEC subsurface removal. This alternative was selected because:
  - MEC identified
  - MD identified in concentrations suggesting it was a target area
  - There is the potential for interactions between receptors and MEC items
  - The remedy is technically feasible and provides the best balance of effectiveness and risk reduction



# Preferred Alternative for Former Maneuver Area A (FTBLS-002-R-05)

- The preferred alternative is MEC surface clearance and MEC subsurface removal. This alternative was selected because:
  - MEC identified
  - MD identified in concentrations suggesting it was a target area
  - There is the potential for interactions between receptors and MEC items
  - The remedy is technically feasible and provides the best balance of effectiveness and risk reduction



#### **General Information**

### Comments on the Proposed Plans will be accepted until December 6, 2016

#### The Proposed Plans are available for review at:

Directorate of Public Works – Environmental (DPW-ED)

Building 622 Taylor Road

Fort Bliss, Texas 79916

Ron Baca

Phone: (915) 568-7979

#### Comments or questions should be addressed to:

United States Army Corps of Engineers – Tulsa District

Attn: Frank Roepke

1645 South 101st East Avenue

Tulsa, Oklahoma 74128

Phone: (918) 669-7444

E-mail: frank.roepke@usace.army.mil

