

Job Name: MSWLF LOWI - Fort Bliss, TExas	Project Number: W912	BV-19-D-0012
	Task	Order W912BV20F0183
Date: 5/12 21	Start Time 7:3.	End Time 1730
Date: 5/12. 24 Site Location: El Paso, Texas	Site Safety Officer:	M

Minimum PPE Requirements

Hard Hat	Jar Safety Glasses	Hi-Viz Vest	✓ Steel Toed Boots	Gloves - work	□ Gloves - Nitrile
----------	-----------------------	----------------	--------------------------	------------------	-----------------------

Other Required PPE

Daily Tasks

Review task specific AHAs; Excavation and trenching; Geotechnical sampling;

Surveying trench locations

Near Misses / Incidents / Special Topics

Non

Chemical Hazards

None

Physical Hazards

Vehicle operations; slips, trips, and falls; excavation and biological; weather; geotechnical sampling, encountering asbestos and medical waste

Hazard Mitigation

Use of proper PPE, situational awareness, good housekeeping practices, use spotters when backing vehicles, check weather forecast at the start of the day, buddy system

Special Equipment / Techniques

Barble

Hospital Name / Address

The Hospitals of Providence Northeast Campus

Approximate distance from Site: 6 miles; Approximate drive time: 11 minutes

Name		Signature	Company
_	7	U	V



Job Name: MSWLF LOWI - Fort Bliss, TExas	Project Number: W9128 Task C	BV-19-D-0012 Drder W912BV20F0183
Date: 5/13/21	Start Time 0800	End Time 18 30
Site Location: El Paso, Texas	Site Safety Officer:	

Minimum PPE Requirements

₽ H	ard Hat	Safety Glasses	Hi-Viz Vest	→ Steel Toed Boots	旧 Gloves - work	Gloves - Nitrile
Other	Require	d PPE				

Daily Tasks

Review task specific AHAs; Excavation and trenching; Geotechnical sampling; Surveying trench locations

Near Misses / Incidents / Special Topics

None

Chemical Hazards

None

Physical Hazards

Vehicle operations; slips, trips, and falls; excavation and biological; weather; geotechnical sampling, encountering asbestos and medical waste

Hazard Mitigation

Use of proper PPE, situational awareness, good housekeeping practices, use spotters when backing vehicles, check weather forecast at the start of the day, buddy system

Special Equipment / Techniques

Buchloc

Hospital Name / Address

The Hospitals of Providence Northeast Campus

Approximate distance from Site: 6 miles; Approximate drive time: 11 minutes

Name	Signature	Company
	~	
	-	



Job Name: MSWLF LOWI - Fort Bliss, TExas	Project Number: W912BV-19-D-0012 Task Order W912BV20F0183		
Date: 5-14-21	Start Time 0730	End Time 1730	
Site Location: El Paso, Texas	Site Safety Officer:	inc	

Minimum PPE Requirements

Ø	Hard Hat		Safety Glasses	⊠ Hi-Viz Vest	 Steel Toed Boots 	Gloves - work	⊠ Gloves - Nitrile
Ot	ther Require	d PPE	None				

Daily Tasks

Review task specific AHAs; Excavation and trenching; Geotechnical sampling;

Surveying trench locations

Near Misses / Incidents / Special Topics

None

Chemical Hazards

None

Physical Hazards

Vehicle operations; slips, trips, and falls; excavation and biological; weather; geotechnical sampling, encountering asbestos and medical waste

Hazard Mitigation

Use of proper PPE, situational awareness, good housekeeping practices, use spotters when backing vehicles, check weather forecast at the start of the day, buddy system

Special Equipment / Techniques

Barlehoe

Hospital Name / Address

The Hospitals of Providence Northeast Campus

Approximate distance from Site: 6 miles; Approximate drive time: 11 minutes

Name	Signature	Company
	U C	



Job Name: MSWLF LOWI – Fort Bliss, TExas	Project Number: W9128 Task C	BV-19-D-0012 Drder W912BV20F0183
Date: 5-17-21	Start Time 0700	End Time 1600
Site Location: El Paso, Texas	Site Safety Officer:	

Minimum PPE Requirements

Ø	Hard Hat	Safety Glasses	B Hi-Viz Vest	 Steel Toed Boots 	Gloves - work	□ Gloves - Nitrile
---	----------	-------------------	------------------	--	------------------	-----------------------

Other Required PPE

Daily Tasks

Review task specific AHAs; Excavation and trenching; Geotechnical sampling;

Surveying trench locations

Near Misses / Incidents / Special Topics

None

Chemical Hazards

None

Physical Hazards

Vehicle operations; slips, trips, and falls; excavation and biological; weather; geotechnical sampling, encountering asbestos and medical waste

Hazard Mitigation

Use of proper PPE, situational awareness, good housekeeping practices, use spotters when backing vehicles, check weather forecast at the start of the day, buddy system

Special Equipment / Techniques

Excavator

Hospital Name / Address

The Hospitals of Providence Northeast Campus

Approximate distance from Site: 6 miles; Approximate drive time: 11 minutes

Name	Signature	Company
		-
	V	



Job Name: MSWLF LOWI - Fort Bliss, TExas	Project Number: W912E	3V-19-D-0012 order W912BV20F0183
Date: 5-18-21	Start Time 0700	End Time (130
Site Location: El Paso, Texas	Site Safety Officer:	

Minimum PPE Requirements

122	Hard Hat	Safety Glasses	Hi-Viz Vest	Steel Toed Boots	Gloves - work	Gloves - Nitrile
-----	----------	-------------------	----------------	--------------------------	------------------	---------------------

Other Required PPE

Daily Tasks

Review task specific AHAs; Excavation and trenching; Geotechnical sampling;

Surveying trench locations

Near Misses / Incidents / Special Topics

Non

Chemical Hazards

None

Physical Hazards

Vehicle operations; slips, trips, and falls; excavation and biological; weather; geotechnical sampling, encountering asbestos and medical waste

Hazard Mitigation

Use of proper PPE, situational awareness, good housekeeping practices, use spotters when backing vehicles, check weather forecast at the start of the day, buddy system

Special Equipment / Techniques

Excavator - Lase 580N

Hospital Name / Address

The Hospitals of Providence Northeast Campus

Approximate distance from Site: 6 miles; Approximate drive time: 11 minutes

Name	Signature	Company
~	110	
	U	



Job Name: MSWLF LOWI – Fort Bliss, TExas	Project Number: W912E Task C	3V-19-D-0012 Order W912BV20F0183
Date: 5-20-21	Start Time 0730	End Time 1650
Site Location: El Paso, Texas	Site Safety Officer:	

Minimum PPE Requirements

Ø	Hard Hat	Safety Glasses	Hi-Viz Vest	Ma Steel Toed Boots	B Gloves - work	Gloves - Nitrile
---	----------	-------------------	----------------	---------------------------	--------------------	---------------------

Other Required PPE

Daily Tasks

Review task specific AHAs; Excavation and trenching; Geotechnical sampling;

Surveying trench locations

Near Misses / Incidents / Special Topics

None

Chemical Hazards

None

Physical Hazards

Vehicle operations; slips, trips, and falls; excavation and biological; weather; geotechnical sampling, encountering asbestos and medical waste

Hazard Mitigation

Use of proper PPE, situational awareness, good housekeeping practices, use spotters when backing vehicles, check weather forecast at the start of the day, buddy system

Special Equipment / Techniques

Exeavator

Hospital Name / Address

The Hospitals of Providence Northeast Campus

Approximate distance from Site: 6 miles; Approximate drive time: 11 minutes

ATTENDEES

400

Name		Signature	Company	
1	0		0	172
		1	5	



Job Name: MSWLF LOWI - Fort Bliss, TExas	Project Number: W912B	V-19-D-0012
	Task O	rder W912BV20F0183
Date: 5-21-21	Start Time 0700	End Time 0900
Site Location: El Paso, Texas	Site Safety Officer:	

Minimum PPE Requirements

	Hard Hat	Safety Glasses	E Hi-Viz Vest	፼ Steel Toed Boots	Gloves - work	□ Gloves - Nitrile
--	----------	-------------------	------------------	--------------------------	------------------	-----------------------

Other Required PPE

Daily Tasks

Review task specific AHAs; Excavation and trenching; Geotechnical sampling;

Surveying trench locations

Near Misses / Incidents / Special Topics

No-e

Chemical Hazards

None

Physical Hazards

Vehicle operations; slips, trips, and falls; excavation and biological; weather; geotechnical sampling, encountering asbestos and medical waste

Hazard Mitigation

Use of proper PPE, situational awareness, good housekeeping practices, use spotters when backing vehicles, check weather forecast at the start of the day, buddy system

Special Equipment / Techniques

Excavator

Hospital Name / Address

The Hospitals of Providence Northeast Campus

Approximate distance from Site: 6 miles; Approximate drive time: 11 minutes



Appendix B – Photographic Log

This page intentionally left blank.

	PHOTOGRAPHIC LOG Fort Bliss Municipal Solid Waste Landfi	11
Project: Limits of Waste Investigation:	Location: Fort Bliss – El Paso, Texas	Date: 10 May 2021
Fort Bliss Municipal Solid Waste Landfil Photograph No.		
1		
Description:	- Andrews	
Preparing to begin trenching at	Marine Contraction	T T An Inc.
TT20-21, facing south.		
	Marine Carlos	A. C.
		ANGE .

		PHOTOGRAPHIC LOG Fort Bliss Municipal Solid Waste Landfi	II
Project:		Location:	Date:
Limits of Waste Investigation	:	Fort Bliss – El Paso, Texas	10 May 2021
Fort Bliss Municipal Solid Waste La	andfill		
Photograph No.	2 15 M 1 2 1 2		
2			
Description:			Contraction of the
	1 1 23		C.C. Suchas
Plastic trash and	1209		
rope observed	St-12		Red and
within trench	194 - 194 - 194 - 194 - 194 - 194 - 194 - 194 - 194 - 194 - 194 - 194 - 194 - 194 - 194 - 194 - 194 - 194 - 194		A sur ?
TT20-21 at the right			The state of the second
side (east) of the	and the second s	A LEAST AND A LEAS	if.
trench. Surveying	1		A Carlo
the western extent	4 gai		
		A State of the second sec	
of waste within the	1	The second states and the se	Carles and Long
trench, facing north.		the second second by the	ALL ALL A
	1917		and the second
	: 4 - 1	and the second	Charles and the second
		and the second	C. M. Carlo V

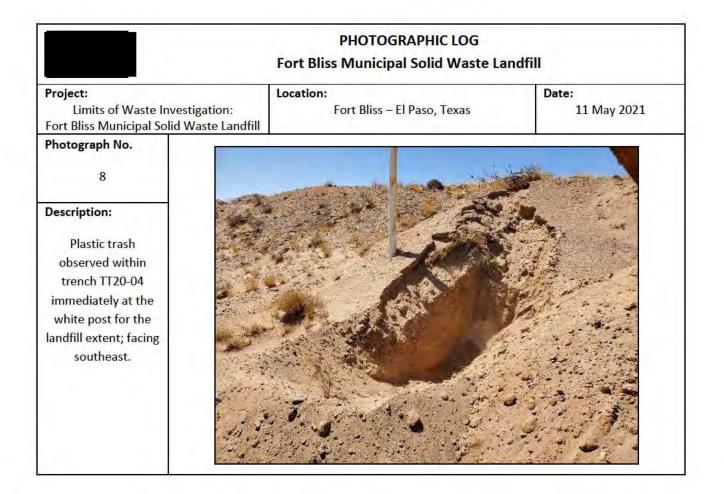
		PHOTOGRAPHIC LOG Fort Bliss Municipal Solid Waste L	andfill
Project: Limits of Waste Ir Fort Bliss Municipal So		Location: Fort Bliss – El Paso, Texas	Date: 10 May 2021
Photograph No. 3			
Description: Facing northeast towards the backfilled and graded area where trench TT20-22 was located.	世.		
iocateu.			

PHOTOGRAPHIC LOG Fort Bliss Municipal Solid Waste Landfill		II
Project:	Location:	Date:
Limits of Waste Investigation:	Fort Bliss – El Paso, Texas	10 May 2021
Fort Bliss Municipal Solid Waste Landfill		
Photograph No.		
4		1
Description:		
Extent excavation and plastic waste observed within trench TT20-23, facing west.		

PHOTOGRAPHIC LOG Fort Bliss Municipal Solid Waste Landfill		
Project: Limits of Waste Investigation: Fort Bliss Municipal Solid Waste Landfill	Location: Fort Bliss – El Paso, Texas	Date: 10 May 2021
Photograph No. 5		
Description: Original location of planned trench TT20-25 was approximately 50 ft east of where the survey staff is located, facing northeast. Trench relocated due to overhead utilities.		

PHOTOGRAPHIC LOG Fort Bliss Municipal Solid Waste Landfill		fill
Project:	Location:	Date:
Limits of Waste Investigation:	Fort Bliss – El Paso, Texas	10 May 2021
Fort Bliss Municipal Solid Waste Lan	fill	
Photograph No.		
6		
Description:		and the second sec
Actual location of trench TT20-25 while being backfilled to grade, facing northeast.		


PHOTOGRAPHIC LOG Fort Bliss Municipal Solid Waste Landfill		andfill
Project: Limits of Waste Investigation: Fort Bliss Municipal Solid Waste Landfi	Location: Fort Bliss – El Paso, Texas	Date: 11 May 2021
Photograph No. 7		
Description: Rattlesnake hazard present onsite.		



<u></u>	PHOTOGRAPHIC LOG Fort Bliss Municipal Solid Waste Landfill	
Project: Limits of Waste Investigation: Fort Bliss Municipal Solid Waste Lan	Location: Fort Bliss – El Paso, Texas dfill	Date: 11 May 2021
Photograph No. 9		1942
Description: Facing south within the excavation for trench TT20-05 at the designated location. No waste observed to the extent of the backhoe.		

	PHOTOGRAPHIC LOG Fort Bliss Municipal Solid Waste Landfill	
Project: Limits of Waste Investigation: Fort Bliss Municipal Solid Waste Landfill	Location: Fort Bliss – El Paso, Texas	Date: 11 May 2021
Photograph No. 10		
Description: Facing south within the excavation for trench TT20-05-2 at the alternate location, 30 feet west of TT20-05.		


	PHOTOGRAPHIC LOG Fort Bliss Municipal Solid Waste Landfill	
Project: Limits of Waste Investigation: Fort Bliss Municipal Solid Waste Landf	Location: Fort Bliss – El Paso, Texas	Date: 11 May 2021
Photograph No. 11		
Description: Facing south within the excavation for trench TT20-06-2 at the relocated position, 28 feet west of the designated location TT20-06. No waste observed.		




	PHOTOGRAPHIC LOG Fort Bliss Municipal Solid Waste La	andfill
Project: Limits of Waste Investigation: Fort Bliss Municipal Solid Waste Land	Location: Fort Bliss – El Paso, Texas fill	Date: 12 May 2021
Photograph No. 13		
Description: Asphalt debris seam along western side of trench TT20-07, facing north-northwest.		

	PHOTOGRAPHIC LOG	
	Fort Bliss Municipal Solid Waste La	andfill
Project: Limits of Waste Investigation: Fort Bliss Municipal Solid Waste Landfill	Location: Fort Bliss – El Paso, Texas	Date: 12 May 2021
Photograph No. 14	*	
Description: Beginning excavation		
at TT20-09, facing east-southeast.		
13-		Lett.

	PHOTOGRAPHIC LOG Fort Bliss Municipal Solid Waste Landfill	
Project: Limits of Waste Investigation: Fort Bliss Municipal Solid Waste Landfill	Location: Fort Bliss – El Paso, Texas	Date: 12 May 2021
Photograph No. 15		
Description: Waste present within excavation at TT20-09 at the interface with the northern perimeter road, facing west.		




	PHOTOGRAPHIC LOG Fort Bliss Municipal Solid Waste Landfill	
Project: Limits of Waste Investigation: Fort Bliss Municipal Solid Waste Landfill	Location: Fort Bliss – El Paso, Texas	Date: 13 May 2021
Photograph No. 17		
Description: personnel collecting geotechnical sample at TT20-10, facing east.		



PHOTOGRAPHIC LOG Fort Bliss Municipal Solid Waste Landfill		
Project: Limits of Waste Investigation: Fort Bliss Municipal Solid Waste Land	Location: Fort Bliss – El Paso, Texas fill	Date: 14 May 2021
Photograph No. 19		
Description: Backfilling operations at TT20-19, looking east.		



	PHOTOGRAPHIC LOG Fort Bliss Municipal Solid Waste Landfill	
Project: Limits of Waste Investigation: Fort Bliss Municipal Solid Waste Landfill	Location: Fort Bliss – El Paso, Texas fill	Date: 14 May 2021
Photograph No. 21		
Description: Road grading following backfilling of TT20-3, looking west.		



	PHOTOGRAPHIC LOG Fort Bliss Municipal Solid Waste Landfill	
Project: Limits of Waste Investigation Fort Bliss Municipal Solid Waste L		Date: 17 May 2021
Photograph No. 23		
Description: Interior pothole location IT20-49 with plastic debris at bottom, looking		
north.	and construction of the	

	PHOTOGRAPHIC LOG Fort Bliss Municipal Solid Waste Landfill	
Project: Limits of Waste Investigation: Fort Bliss Municipal Solid Waste Landf	Location: Fort Bliss – El Paso, Texas	Date: 17 Мау 2021
Photograph No. 24	A State of the second second	
Description: Interior location IT20-35, scraped to six inches with visible waste on surface, looking east.		

	PHOTOGRAPHIC LOG Fort Bliss Municipal Solid Waste Landfill	
Project: Limits of Waste Investigation: Fort Bliss Municipal Solid Waste La		Date: 17 May 2021
Photograph No. 25	1	
Description: Surveying debris at IT20-09, looking north.		

	PHOTOGRAPHIC LOG Fort Bliss Municipal Solid Waste Landfill	
Project: Limits of Waste Investigation: Fort Bliss Municipal Solid Waste Land	Location: Fort Bliss – El Paso, Texas	Date: 17 May 2021
Photograph No. 26 Description: Surface completion at IT20-145, looking northwest.		

	PHOTOGRAPHIC LOG Fort Bliss Municipal Solid Waste La	andfill
Project: Limits of Waste Investigation: Fort Bliss Municipal Solid Waste Land	Location: Fort Bliss – El Paso, Texas	Date: 18 May 2021
27 Description: Excavating IT20-07, looking south.		

	PHOTOGRAPHIC LOG	a dell
	Fort Bliss Municipal Solid Waste La	inatili
Project: Limits of Waste Investigation: Fort Bliss Municipal Solid Waste Landf	Location: Fort Bliss – El Paso, Texas	Date: 18 May 2021
Photograph No. 28		
Description:	AN CONTRACTOR	Nº2
Surveying waste at		
IT20-23 following	A Carlos - 1/2	San Ne
excavation, looking		
north.		
		and the second secon
5		
and the second se		Mar Star
and the		
	ACCESSION AND A SECOND	
F. Stra		here a survey of