Fort Bliss Limits of Waste Investigation 30056989



Photograph: CP-11-2

Description: Cinder block wall measuring up to 2.5 feet. Possible paint can be leadbased paint.

Location: Fort Bliss

Landfill

Photograph taken by:

Date: 5/27/2021



Photograph: CP-11-3

Description: Some asphalt mixed within the concrete pile along with rebar and/or steel

wires.

Location: Fort Bliss Landfill

Photograph taken by:

Fort Bliss Limits of Waste Investigation 30056989



Photograph: CP-11-4

Description: Top view of concrete pile. Visible are some street curb concrete pieces.

Location: Fort Bliss

Landfill

Photograph taken by:

Date: 5/27/2021



Photograph: CP-11-5

Description: Some visible rebar steel wire within the concrete pile.

Location: Fort Bliss

Landfill

Photograph taken by:

Fort Bliss Limits of Waste Investigation 30056989



Photograph: CP-11-6

Description: Large pieces of concrete some measuring up to 5 feet in length visible in the concrete pile along with steel pipes and steel rebar wire.

Location: Fort Bliss

Landfill

Photograph taken by:

Date: 5/27/2021



Photograph: CP-11-7

Description: Possible lead-based paint chipping from a cinder block wall near pile of broken up concrete.

Location: Fort Bliss

Landfill

Photograph taken by:

Fort Bliss Limits of Waste Investigation 30056989



Photograph: CP-12-1

Description: Large concrete structure found on north side of landfill. Vertical height of about 6 feet.

Location: Fort Bliss

Landfill

Photograph taken by:

Date: 5/27/2021



Photograph: CP-12-2

Description: Concrete Structure approximately 20 feet away from another concrete structure that measures about 6 feet tall.

Location: Fort Bliss

Landfill

Photograph taken by:

Fort Bliss Limits of Waste Investigation 30056989



Photograph: CP-13-1
Description: Large
concrete structure
similar as CP-12-1 but
measuring a width of
about 4 feet.

Location: Fort Bliss

Landfill

Photograph taken by:

Date: 5/27/2021



Photograph: CP-13-2

Description: Concrete structure measuring about 6 feet tall.

Location: Fort Bliss

Landfill

Photograph taken by:

Date: 5/27/2021

5/27/2021

Fort Bliss Limits of Waste Investigation 30056989



Photograph: CP-13-3

Description: Looking northeast at side of concrete structure.

Location: Fort Bliss

Landfill

Photograph taken by:

Date: 5/27/2021

5/27/2021



Photograph: CP-14-1

Description: Visible small pieces of concrete thrown across the northeastern portion of the landfill.

Location: Fort Bliss

Landfill

Photograph taken by:

Fort Bliss Limits of Waste Investigation 30056989



Photograph: CP-14-2
Description: More
visible pieces of
concrete measuring up
to 3 feet thrown across
the northeastern portion
of the landfill.

Location: Fort Bliss

Landfill

Photograph taken by:

Date: 5/27/2021



Photograph: CP-15-1

Description: Massive concrete structure, possible a foundation for a column at one point.

Location: Fort Bliss

Landfill

Photograph taken by:

Date: 5/27/2021

5/27/2021

Fort Bliss Limits of Waste Investigation 30056989



Photograph: CP-15-2

Description: The center piece of the massive structure is about 3 feet in diameter.

Location: Fort Bliss

Landfill

Photograph taken by:

Date: 5/27/2021



Photograph: CP-15-3

Description: Same concrete structure as previous photo with measuring up to 8 feet

wide.

Location: Fort Bliss

Landfill

Photograph taken by:

Fort Bliss Limits of Waste Investigation 30056989



Photograph: CP-16-1

Description: Concrete structure with steel wire measuring about 2.5

feet tall.

Location: Fort Bliss

Landfill

Photograph taken by:

Date: 5/27/2021

5/27/2021



Photograph: CP-16-2

Description: Same concrete structure as previous photo with measuring up to 8 feet

wide.


Location: Fort Bliss

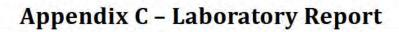
Landfill

Photograph taken by:

Date: 5/27/2021

5/27/2021





November 2021 Appendix C

This page intentionally left blank

November 2021 Appendix C



PROJECT ASTM SOIL CLASSIFICATION REPORT SOIL SIEVE ANALYSIS, HYDROMETER ANALYSIS ATTERBERG LIMITS, SOIL CLASSIFICATION **TEST RESULTS**



CQC PROJECT NO:

ATCQC21-001-22 (Misc.)

PROJECT NAME:

Laboratory Testing Services

Fort Bliss Geotech Samples Project

Certified Project Manager

REPORT DATE: 06/28/21

CLIENT:



PCN No.: 21-2633-1

SAMPLE NO .: 1

SAMPLE INFORMATION:

Sieve

Size/No.

3"

11/2"

1"

3/4"

1/2"

3/8"

#4

#10

#40

#100

#200

DELIVERED DATE: 6/15/2021

SAMPLED BY:

Client

ARRIVAL TIME:

NA

SOIL SAMPLE LOCATION: Provided Soil Material (1-Gal. Bag) - IT20-10, approx. 0'-1/2' below existing

DEPARTURE TIME:

NA

grade elevation (Per Client).

STAND-BY TIME:

SPECIFIED USE: -

Sieve Analysis Test: ASTM C 136, D 6913

Percent

Retained

0

0

0

0

0

4

8

29

66

78.2

SOIL / DESCRIPTION: Provided Soil Material (1-Gal. Bag) - Project Sample No. 1 (IT20-10) / Fine to Medium Grained, Light Brown, Silty Sand

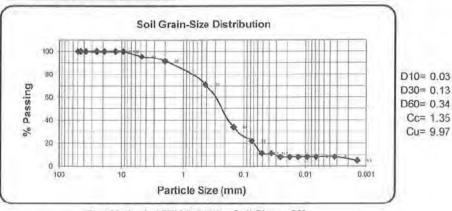
with traces of fine gravel.

Material

Specification

% Passing

SAMPLE TEST RESULTS:



Test Method: ASTM D 2487 - Soil Class: SM

21.8 Particle Size Distribution (Hydrometer Analysis): ASTM D7928

Percent

Passing

100

100

100

100

100

100

96

92

71

34

D (mm)	Mass Finer (%)
0.051	11,2
0.0361	11.2
0.0258	8.0
0.0182	8.0
0.0133	8.0
0.0094	8.0
0.0067	8.0
0.0033	8.0
0.0014	4.8

Esti	ma (%)	12.44
Gravel	T	4.4
Sand	1	73.7
Fines	-	21.8
Silt	-	13.8
Clay	-	8.0

Atterberg Limits Test: ASTM D 4318

Limit Test	Index Test Result	Fill Material Specification
LL	NV	
PL	NV	. e
PI	NPT	

Comment:

NPT- Nonplastic by Test / NS - Not Specified / NV - No Value / NA - Non

Applicable

FILE COPY


Reference Specifications:

11 Specification not provided by Client.

Remarks: *Specification not provided by Client.

REPORT DISTRIBUTION





Page Call-Out" - General Material Observation and Sampling Field Report DAY M W S WEATHER Sunny Clear Overcast Rain Snow TEMP (°F) Below 40 (50 - 70 40 - 50 70 - 90 Above 90 WIND Still Moderate High Relates to PCN No HUMIDITY Low Moderale High 6/15/2021 Contractor: ATCUL21-001-22 CLIENT CQC Technician: Project Name: 1.) Existing Subgrade Soil 2) Existing Backfill 3) Import Fill 4) Aggregate Base Course 5) Gravel AND HYDROMETER 7.) Concrete Cores (8) Other: **Material Sampled** Visual Description of Material or Type Quantity (Proctor, HMAC, etc...) SAMPLES 1 GALLON Remarks (Sample Location, etc....): IT20-20, IT20-30, ITZ0-40 TT20-50 20-10 TT 20-20 Material / Ground Temp. (°F): Material Sampled Visual Description of Material or Type Quantity (Proctor, HMAC, etc...) Remarks (Sample Location, etc...): Material / Ground Temp. (°F): Comments: 3WPM Arrived at Site: Total Tech Time: Stand by Time: Departed from Site: Acknowledgement of Field Tests and Report, please print and date: (PRINT NAME)

Per authorized scope of work testing services performed on a "Call-Out" basis. Full time testing services may be requested by Client if authorized as an additional service. This field report contains information related to the referenced project and should be considered preliminary. Test results or data are subject to review prior to inclusion in our projects reports. Engineering evaluations or opinions regarding suitability of subject work or materials should not be constituted from this information. Requested testing services are performed under the supervision of the superv

1) Client - White

2) File - Yellow

3) General Contractor - Pink



PROJECT ASTM SOIL CLASSIFICATION REPORT SOIL SIEVE ANALYSIS, HYDROMETER ANALYSIS ATTERBERG LIMITS, SOIL CLASSIFICATION **TEST RESULTS**



CQC PROJECT NO: PROJECT NAME:

SAMPLE INFORMATION:

ATCQC21-001-22 (Misc.)

Laboratory Testing Services

Fort Bliss Geotech Samples Project

Certified Project Manager

REPORT DATE: 06/28/21

CLIENT:



PCN No.: 21-2633-2

SAMPLE NO.: 2

DELIVERED DATE: 6/15/2021

SAMPLED BY: Client

ARRIVAL TIME: NA

SOIL SAMPLE LOCATION: Provided Soil Material (1-Gal. Bag) - IT20-20, approx. 0'-1/2' below existing

DEPARTURE TIME:

NA

grade elevation (Per Client).

STAND-BY TIME:

SPECIFIED USE: --

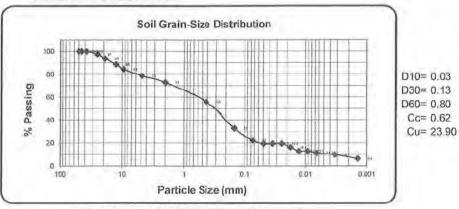
SOIL / DESCRIPTION: Provided Soil Material (1-Gal. Bag) - Project Sample No. 2 (IT20-20) / Fine to Coarse Grained, Brown, Clayey Sand

with fine gravel.

Sieve Analysis Test: ASTM C 136, D 6913

Sieve Size/No.	Percent Retained	Percent Passing	Fill Material Specification % Passing
3"	0	100	*
11/2"	.0	100	
4"	3	97	
3/4"	6	94	
1/2"	- 11	89	
3/8"	16	84	
#4	21	79	
#10	27	73	
#40	44	56	
#100	67	33	
#200	77.7	22.3	

SAMPLE TEST RESULTS:



Test Method: ASTM D 2487 - Soil Class: SC

Particle Size Distribution (Hydrometer Analysis): ASTM D7928

D (mm)	Mass Finer (%)
0.0495	19.3
0.035	19.3
0.0248	19.3
0.0177	16.1
0.013	12.9
0.0092	12.9
0.0066	11.3
0.0033	9.7
0.0014	6.4

Esti	ma (%)	72,83
Gravel	-	21.5
Sand	-	56.2
Fines	1	22.3
Silt	1	11.0
Clay		9.7

Atterberg Limits Test: ASTM D 4318

Limit Test	Index Test Result	Fill Material Specification
11	22	4
PL	12	
PI	10	*

Comment:

NPT- Nonplastic by Test / NS - Not Specified / NV - No Value / NA - Non Applicable

Reference Specifications:

11 Specification not provided by Client.

Remarks: *Specification not provided by Client.

REPORT DISTRIBUTION

Certified Project Manager



Page ___ of _ "Call-Out" - General Material Observation and Sampling Field Report

	WEATHER	Sunny	Clear	Overcast	Rain	Snow
	TEMP ('F)	Below 40	40 - 50	(50 - 70	70 - 90	Above 90
	WIND	Still	Moderate	High	Relates to PC	N No.:
	HUMIDITY	Low	Moderate	High	21-20	033-2
1 locloses						
Date: 6/15/2021			Contractor:			
Project Name:	ATCUL21-0	101-22)	CQC Technician:	CLIENT		
1.) Existing Subgrade Soil	2) Existing	Backfill 3) Imp	ort Fill 4) Aggred	jate Base Course	5) Gravel	
6) HMAC 7.) Concrete Co	1			PRIMETER / PLA		N ST N
Material Sampled (Proctor, HMAC, etc)		antity	Visual Des	scription of Material	or Type	
8	7-	16 Mugas /	IRAG SAMPLES			
Remarks (Sample Location	n, etc):	2-6-1-	200	30, ITZO-40, I		
	Ī	720-10, 11	20-40, IT 20-3	30, ITZO-40, I	T20-50	
	T	F20-10 ,TT2	10-20			
Material / Ground Temp.						
Material Sampled (Proctor, HMAC, etc)		antity	Visual Des	scription of Material	or Type	
Remarks (Sample Location	ı, etc):					
	ages 4				-APV	
Material / Ground Temp. (T-):					
Comments:						
Arrived at Site: 3 PPN	1	Total Tech Tir	ne:	Stand by Ti	me:	
Departed from Site:						
cknowledgement of Field Tests	and Report,	please print and da	ite:	100.00 12 100		
			06/15	(PRINT NAP	VIE)	
			06/15	(DATE)	-

Per authorized scope of work testing services performed on a "Call-Out" basis. Full time testing services may be requested by Client if authorized as an additional service. This field report contains information related to the referenced project and should be considered preliminary. Test results or data are subject to review prior to inclusion in our projects reports. Engineering evaluations or opinions regarding suitability of subject work or materials should not be constituted from this information. Requested testing services are performed under the supervision of triplicate form and format should be considered a proprietary product of

1) Client - White

2) File - Yellow

3) General Contractor - Pink



PROJECT ASTM SOIL CLASSIFICATION REPORT SOIL SIEVE ANALYSIS, HYDROMETER ANALYSIS ATTERBERG LIMITS, SOIL CLASSIFICATION **TEST RESULTS**



CQC PROJECT NO:

ATCQC21-001-22 (Misc.)

PROJECT NAME: **Laboratory Testing Services**

Fort Bliss Geotech Samples Project

Certified Project Manager

REPORT DATE: 06/28/21

CLIENT:



PCN No.: 21-2633-3

SAMPLE NO.: 3

SAMPLE INFORMATION:

Sieve

Size/No.

11/2"

1"

3/4"

1/2

3/8"

#4

#10

#40

#100

#200

DELIVERED DATE: 6/15/2021

SPECIFIED USE: --

Sieve Analysis Test: ASTM C 136, D 6913

Percent

Retained

0

0

0

2

2

6

8

23

62

78.7

SAMPLED BY:

Client

ARRIVAL TIME:

NA

SOIL SAMPLE LOCATION: Provided Soil Material (1-Gal. Bag) - IT20-30, approx 0'-1/2' below existing

DEPARTURE TIME: STAND-BY TIME:

NA

grade elevation (Per Client).

Material

Specification

% Passing

SOIL / DESCRIPTION: Provided Soil Material (1-Gal. Bag) - Project Sample No. 3 (IT20-30) / Fine to Medium Grained, Brown, Silty Sand with

some fine gravel.

Percent

Passing

100

100

100

100

98

98

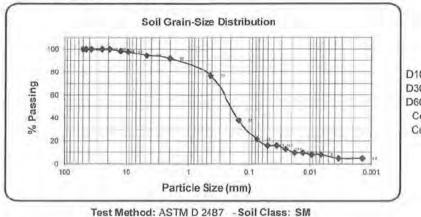
94

92

77

38

SAMPLE TEST RESULTS:



D10= 0.04 D30= 0.11

D60= 0.31

Cc= 1.21 Cu= 8.69

21.3 Particle Size Distribution (Hydrometer Analysis): ASTM D7928

D (mm)	Mass Finer (%)
0.05	16.1
0.0354	16.1
0.0255	12.9
0.018	9.6
0.0132	9.6
0.0094	8.0
0.0066	8.0
0.0034	4.8
0.0014	4.8

	ima (%)	ted
Gravel	*****	5.6
Sand		73.1
Fines		21.3
Silt	1	13.3
Clay		4.8

Atterberg Limits Test: ASTM D 4318

Limit Test	Index Test Result	Fill Material Specification
LL	NV	
PL	NV	*
PI	NPT	1

Comment:

NPT- Nonplastic by Test / NS - Not Specified / NV - No Value / NA - Non Applicable

Reference Specifications:

111 Specification not provided by Client.

Remarks: *Specification not provided by Client.

REPORT DISTRIBUTION

ertified Project Manager



Supervised and Reviewed By:

